

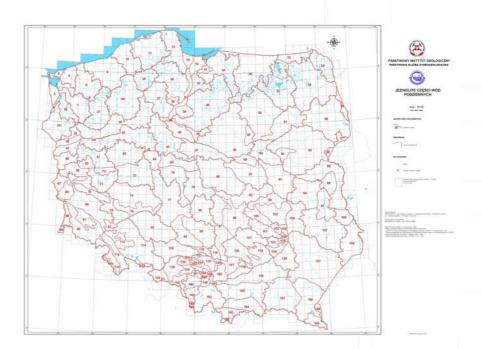


Outline

- 1. Introduction
- 2. Co-operation
- 3. Institutions cycle
- 4. International Transboundary Commissions
- 5. Seminars and Projects
- 6. Database
- 7. Summary

INTRODUCTION

- WATER FRAMEWORK DIRECTIVE (2000/60/WE)
- GROUNDWATER DIRECTIVE (80/86/WE)
- WATER ACT
- ENVIRONMENT PROTECTION ACT

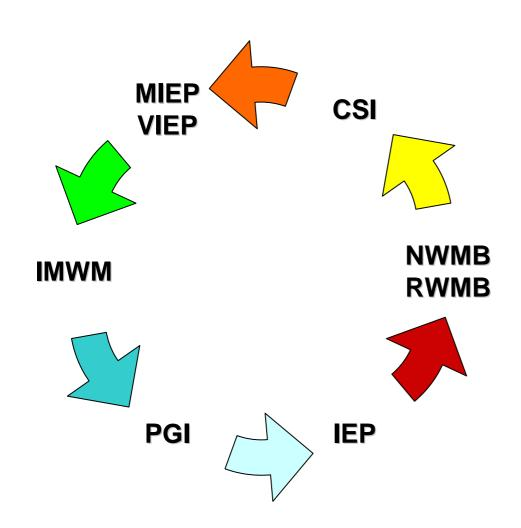


CO-OPERATION

- One goal to protect environment –water resources
- One medium water
- One solution integrated approach
- To consider groundwater resources to solve water management problems
- Partners for co-operation



WATER MANAGEMENT INSTITUTION CYCLE



PGI – Polish Geological Institute IMWM – Institute of Meteorology and Water Management IEP – Institute of Environmental Protection

NWMB - National Water Management Board RWMB - Regional Water Management Board

MIEP – Main Inspectorate for Environment Protection VIEP – Voivodship Inspectorate for Environment Protection

CSI - Chief Sanitary Inspectorate

SEMINARS

Groundwater Modeling – Water Framework Directive

Karłów, POLAND – June 2006

Organised by: PGI and European Commision DG Enlargment

International team of experts

Addressed to:

Regional Water Management Boards Voivodship Inspectorates for Environment Protection

Actions:

Theoretical background

Case study – international and local

SEMINARS

Groundwater Modeling – Water Framework Directive

Karłów, POLAND – June 2006

Main goals:

Capabilities of hydrogeological modeling

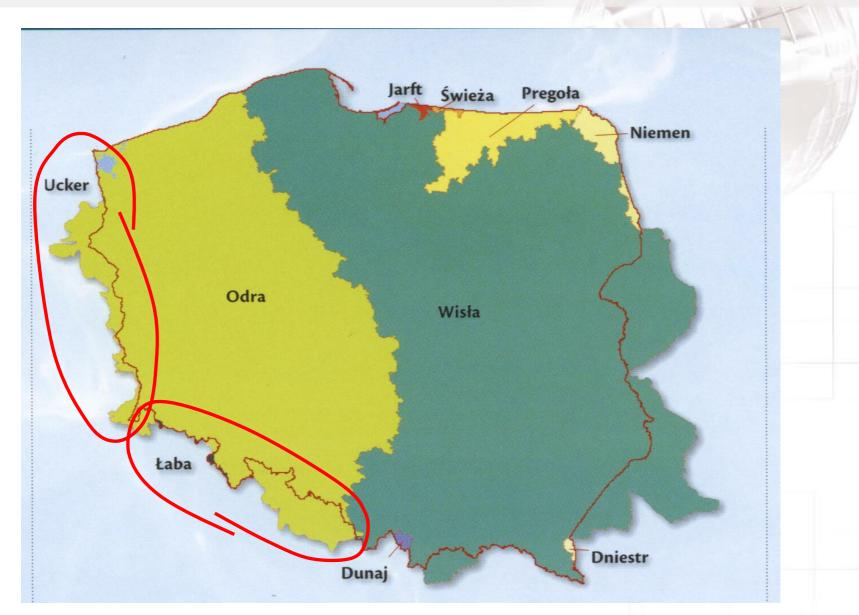
Tool for preparation of Water Management Plans in River Basin

Assessment of expert team projects

Closer cooperation



RIVER BASINS



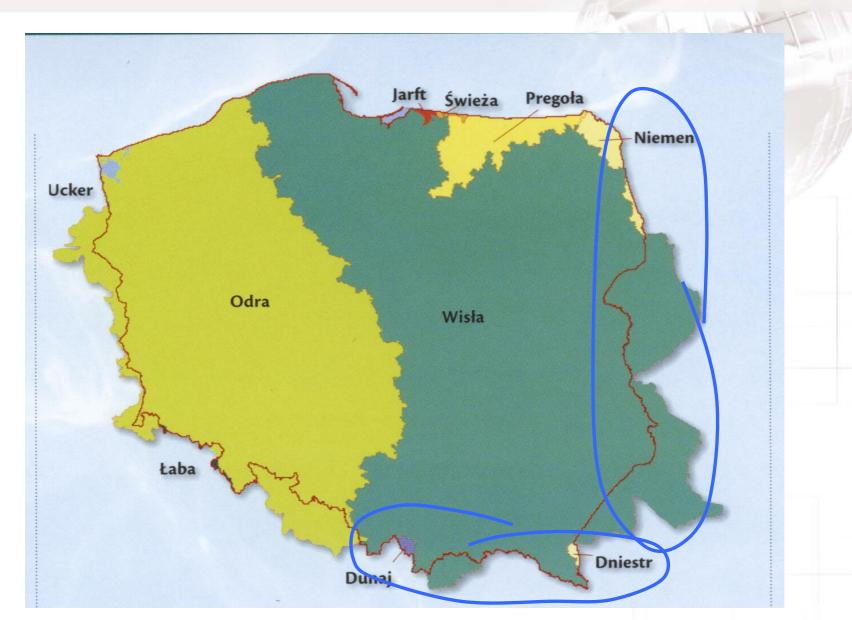
TRANSBOUNDARY WATER COMMISSION

International Commission for the Protection of the Odra River against Pollution

International Commission for the Protection of the Danube River

International Commission for the Protection of the Elbe River

RIVER BASINS



TRANSBOUNDARY WATER COMMISSION

Polish – Ukrainian Transboundary Water Commission

Polish – Slovakian Transboundary Water Commission

NEW PROJECTS

Sustainable use and protection of groundwater resources – Poland – Ukraine transboundary monitoring and water management system

NATO Pilot Project Workshop – August 2006







NEW PROJECTS

INTERREG IIIA / TACIS CBC

Training in groundwater WFD monitoring for building transboundary network in Poland – Ukraine border area

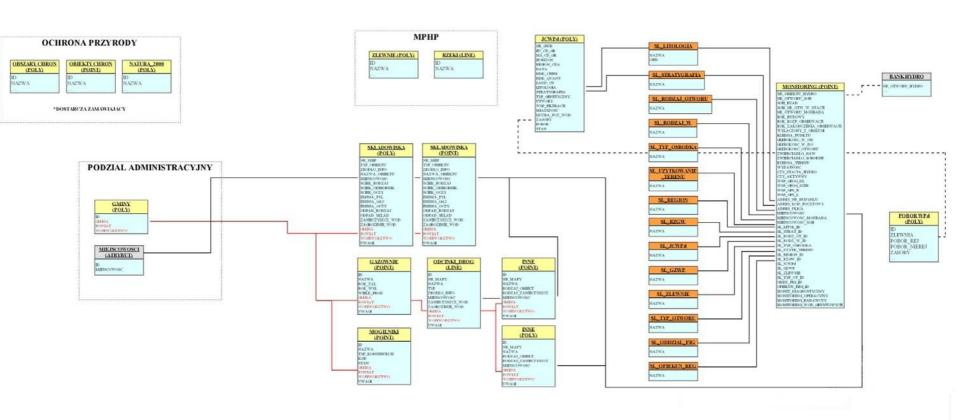
GLOBAL ENVIRONMENT FUND

Sustainable Use of the Mesozoic Transboundary Aquifer Poland-Belarus-Ukraine

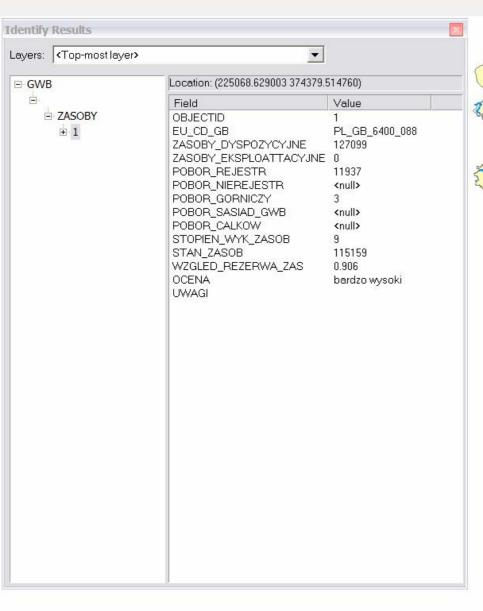
EU 7 Framework Programme

DATABASE

STRUKTURA BAZY DANYCH JEDNOLITYCH CZESCI WOD PODZIEMNYCH

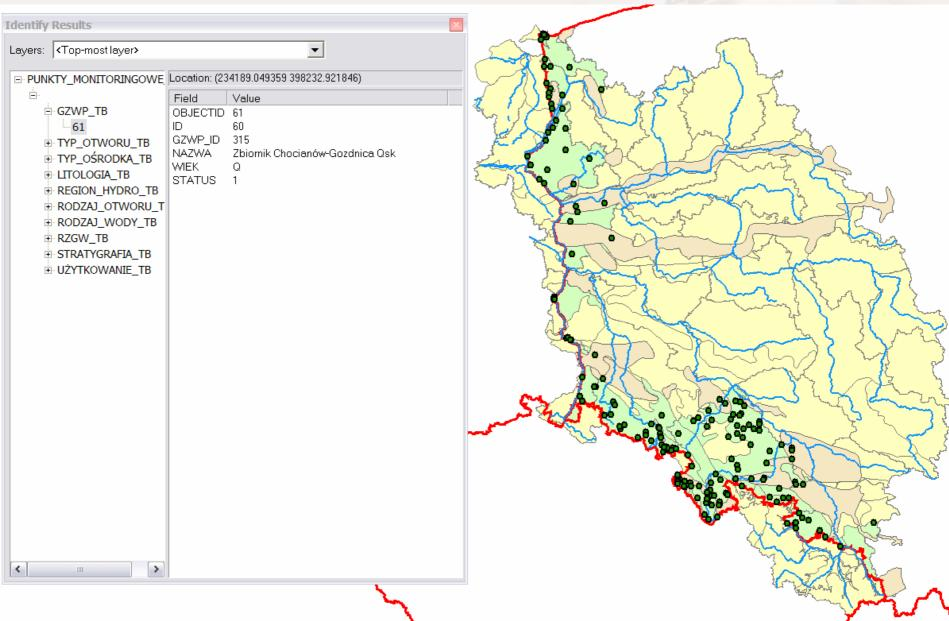


GWB Characteristics





Groundwater Monitoring



SUMMARY

Co-operation in transboundary areas

Integrated water management system

International projects

Reference monitoring points

We have to work together!



Tomasz Nałęcz, Polish Hydrogeological Survey